# 'BOAT IN" CAMPGROUNDS 📼 🔼



A Federal Dock Permit is required to use any USFS or NPS dock on Lake Chelan - May 1 to October 31

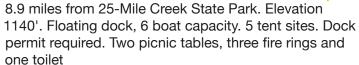
### U.S. FOREST SERVICE











# DEER POINT 🛕 💳 🛧 🚮

3.6 miles from 25-Mile Creek State Park. Elevation 1140'. Floating dock, 8 boat capacity. 5 tent sites. Dock permit required. Picnic tables, fire rings and two toilets. Good shelter from down-lake winds but no protection from up-lake winds.

17.9 miles from 25-Mile Creek State Park. Elevation 1140'. Floating dock, 6 boat capacity. 4 tent sites. Dock permit required. Fire rings, picnic tables and one toilet.

# GRAHAM HARBOR 🛕 🖚 🛧 🚮 📶





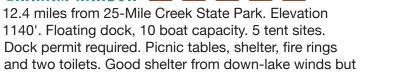












### GRAHAM HARBOR CREEK

no protection from up-lake winds.



12.6 miles from 25-Mile Creek State Park. 1 fixed dock with 4 boat capacity. Dock permit required. 4 tent sites, picnic tables, fire rings and 2 toilets.

### LUCERNE 🛕 🖚 🛧 🛍







21 miles from 25-Mile Creek State Park. Elevation 1140'. Dock and boat basin, 11 boat capacity. 3 tent sites. Dock permit required. Picnic tables, fire rings and two toilets. Adjacent to Forest Service Guard Station.







3.7 miles from 25-Mile Creek State Park. Elevation 1140'. Dock and 17 boat capacity. 1 shelter. Dock permit required. Seven picnic tables, seven fire rings and two toilets. Popular picnic area.

### MOORE POINT 🛕 💳 🛧 🚮









### 23.8 miles from 25-Mile Creek State Park. Elevation 1140'. Fixed dock, 3 boat capacity. 1 shelter. Dock permit required. Four picnic tables, four campfire rings, shelter, two toilets and bear box.

15.4 miles from 25-Mile Creek State Park. Elevation 1140'. Floating dock, 3 boat capacity. 6 tent sites. Dock permit required. Five fire rings, five picnic tables, three toilets and bear box.

### REFRIGERATOR HARBOR 🔼 💳 🕂 🚮









### permit required. Accessible year-round. Four picnic tables, four fire rings, shelter and two toilets. Good down-lake wind protection but no protection from uplake winds.

21.1 miles from 25-Mile Creek State Park. Elevation

1140'. 4 boat capacity, 1 shelter. 4 tent sites. Dock

### SAFETY HARBOR 🛕 💳 🛧 🚮 📶









5.5 miles from 25-Mile Creek State Park. Elevation 1140'. Floating dock, 6 boat capacity. 4 tent sites. Dock permit required. Two picnic tables, two fire rings, shelter and one toilet. Good shelter from both up and downlake winds.

# NATIONAL PARK SERVICE



25.8 miles from 25-Mile Creek State Park. Elevation 1140'. Floating dock, 4 boat capacity. 2 tent sites. Dock permit required. One fire rings, a picnic table, one toilet and a communal food storage locker.













27.2 miles from 25-Mile Creek State Park. Floating dock, 2 boat capacity. 2 tent sites. Dock permit required. 1 shelter, 1 picnic table, a fire rings and 1 toilet.

### PURPLE POINT

28.3 miles from 25-Mile Creek State Park, 0.3 miles from Stehekin Landing, Floating dock, 15 boat capacity, 6 tent sites. Dock permit required. 6 picnic tables and 1 flush toilet.

### STEHEKIN LANDING

28 miles from 25-Mile Creek State Park, 1 large dock with 3 sections, 45 boat capacity. Provides access to Stehekin. No campground. Dock permit required.

# WEAVER POINT 🔼 💳 开 🚮

29 miles from 25-Mile Creek State Park, 0.3 miles from Stehekin Landing. 2 floating docks, 16 boat capacity. 16 tent sites. Dock permit required. 16 picnic tables, 2 flush and 6 pit toilets. Potable water and communal food storage locker

# DRIVE TO" CAMPGROUNDS

# ANTILON LAKE 🛕 🚮

14 miles from Chelan at the north end of Antilon Lake. Elevation 2400'. Dispersed sites. Trailers not advised. No fee. Vault toilets, no campfire rings or picnic tables. Bring drinking water and pack out all garbage.

### GROUSE MOUNTAIN 🛕 🛧 🛍

11 miles from 25-Mile Creek State Park on FS Road 5900. Elevation 4425'. 4 tent sites. Trailers not advised. No fee. No water. Pit toilets, campfire rings and picnic tables. Heavily used during hunting season.

### HANDY SPRINGS 🔼 🛧 🛍







18 miles from 25-Mile Creek State Park on FS Road 5900. Elevation 6300'. Primitive campground. 1 tent site. Trailers not advised. No fee. Spring water is available must be treated. One table, one fire ring, one toilet.

# JUNIOR POINT 🛕 🛧 🚮

16 miles from 25-Mile Creek State Park on FS Road 5900. Elevation 6600'. 5 tent sites. Trailers not advised. No fee. No water. Viewpoint, pit toilets, campfire rings, and picnic tables.

# SNOWBERRY BOWL 🛕 🗗 🛧 🚮











3.5 miles from 25-Mile Creek State Park on FS Road 8410. Elevation 2000'. 7 single sites. 2 double sites. Accessible to all but largest RV's. \$10/night (extra vehicle \$8). Water, picnic tables, campfire rings and vault toilets.






35 miles from Chelan. Elevation 6475'. Primitive campground. 3-4 sites. Trailers not advised. No fee. No potable water. Picnic tables, fire rings and pit toilets. No stock water.

# WINDY CAMP 🛧 🛧 🚮

15 miles SW of Snowberry Bowl Campground on FS Road 8410. Elevation 5900'. Primitive campground. 2 sites. Trailers not advised. No fee. Picnic tables, fire rings, one toilet.

20 miles south of Twisp, 5 miles west of Hwy 153. Elevation 2400'. 12 sites. 25' max trailer length. \$8/night. Tent camping, trailer camping, picnic tables, restrooms, fishing, hiking trail, bike trail, motorcycle trail. Locted on Methow Valley Ranger District, (509) 996-4003.

# U.S. FOREST SERVICE AND NATIONAL PARK SERVICE Lake Chelan CAMPGROUNDS





**Forest** Service Okanogan-Wenatchee **National Forest** 



**National** Park Service

**Lake Chelan National Recreation** Area



NATIONAL FOREST Lake Chel

**FOREST WEBSITE:** 

FS.USDA.GOV/OKAWEN

CHELAN RANGER DISTRICT

428 W. WOODIN AVENUE

**CHELAN, WA 98816** 

(509) 682-4900



USDA is an equal opportunity provider, employer and lender.

■ Stir embers after they are covered with water and make sure everything is wet.

- Feel the coals, embers, and any partially-burned wood with your hands. Everything (including the rock fire ring) should be cool to the touch.
- When you think you are done, take an extra minute and add more water.
- Finally, check the entire campsite for possible sparks or embers, because it only takes one to start a forest fire.

REMEMBER... IF IT IS TOO HOT TO TOUCH, IT IS TOO HOT TO LEAVE.

PLEASE TAKE TIME TO COMPLETELY PUT OUT YOUR CAMPFIRE AND PREVENT A WILDFIRE!