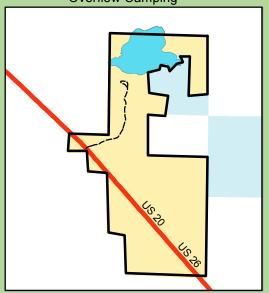


## **Overflow Camping Areas** on BLM Solar Eclipse August, 2017

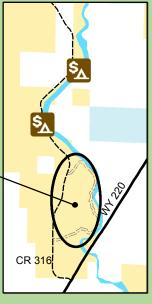
Goldeneye Reservoir **Overflow Camping** 



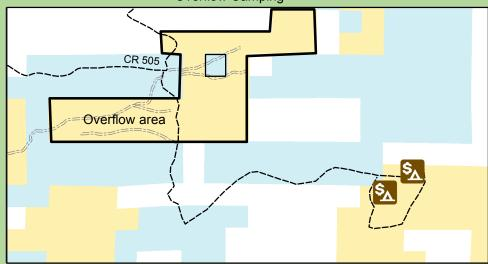
North Platte River **Overflow Camping** 

Full fire restrictions will be in effect. NO FIRES anywhere (including campgrounds) on **BLM** public lands. Call 307-261-7600 for updates.

Overflow area



Muddy Mountain **Overflow Camping** 



## Legend Bureau of Land Campground Management Improved Private **Gravel Road** State

Date: 3/13/2017 User: taowens Path: W:\Eclipse\Eclipse Overflow Areas.mxd

Unimproved Water ==== Two-Track Road

Camping is authorized on BLM public lands ONLY. It is illegal to camp on WY State Lands. Motorized travel more than 300ft off existing roads PROHIBITED. Please Leave No Trace of your visit so others may enjoy public lands.

No warranty is made by the Bureau of Land Management as to the accuracy, reliability, or completeness of these data. Original data

8.5

ere compiled from various sources. This information may not meel National Map Accuracy Standards. This project was developed through digital means and may be updated without notice.